

Figure 15: Item 4 - Item 4 - Existing Land Zoning Map (LZN)

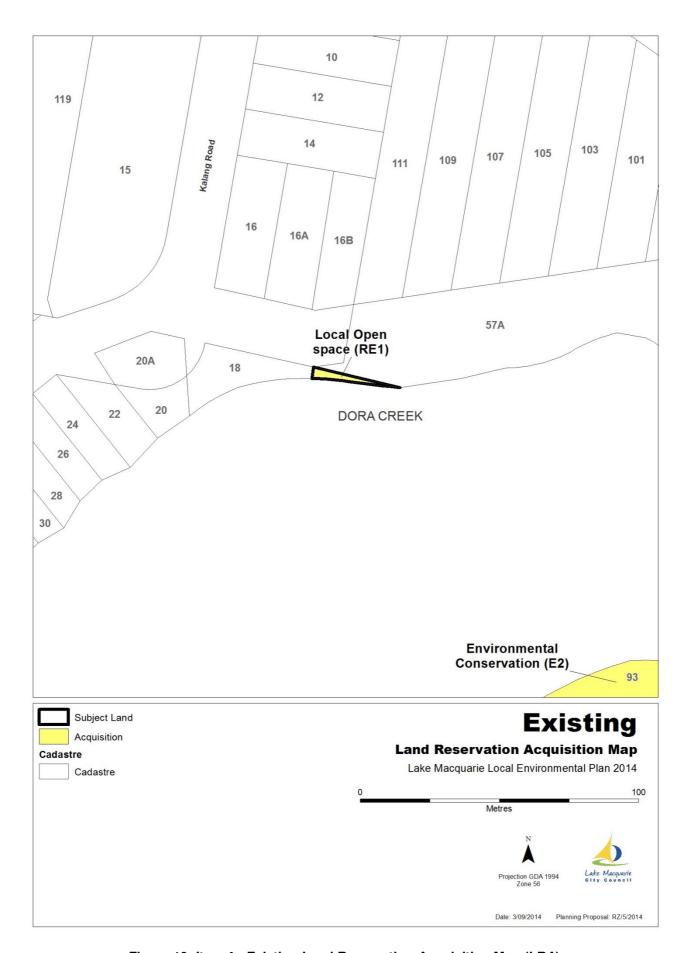


Figure 16: Item 4 - Existing Land Reservation Acquisition Map (LRA)

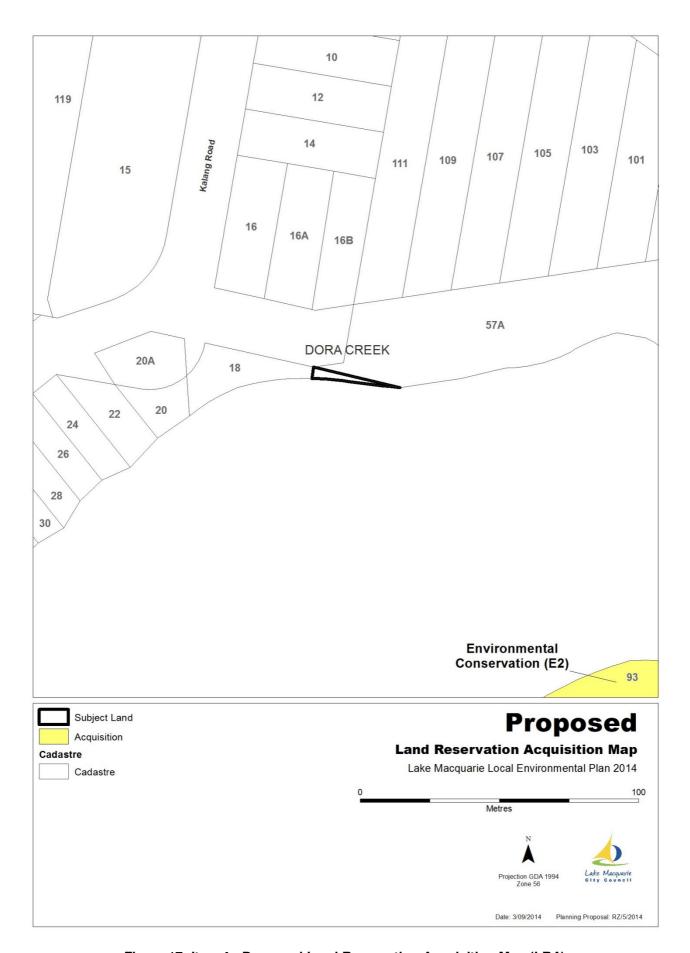


Figure 17: Item 4 - Proposed Land Reservation Acquisition Map (LRA)

Item 5: 15 Norman Avenue, SUNSHINE

- Figure 18: Item 5 Aerial photograph of subject land
- Figure 19: Item 5 Existing Land Zoning Map (LZN)
- Figure 20: Item 5 Existing Land Reservation Acquisition Map (LRA)
- Figure 21: Item 5 Proposed Land Reservation Acquisition Map (LRA)




Figure 18: Item 5 - Aerial photograph of subject land

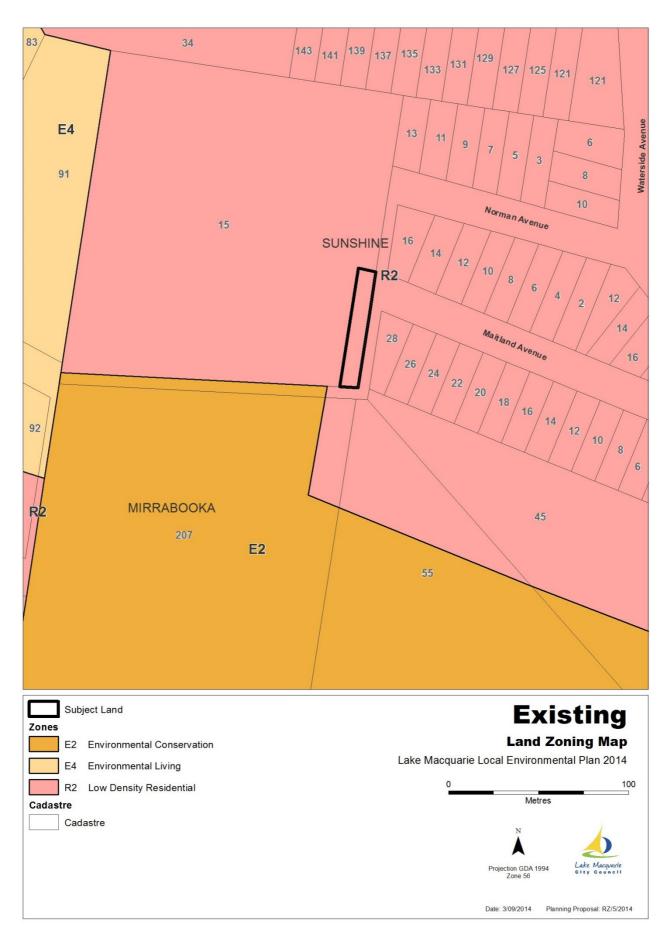


Figure 19: Item 5 - Existing Land Zoning Map (LZN)

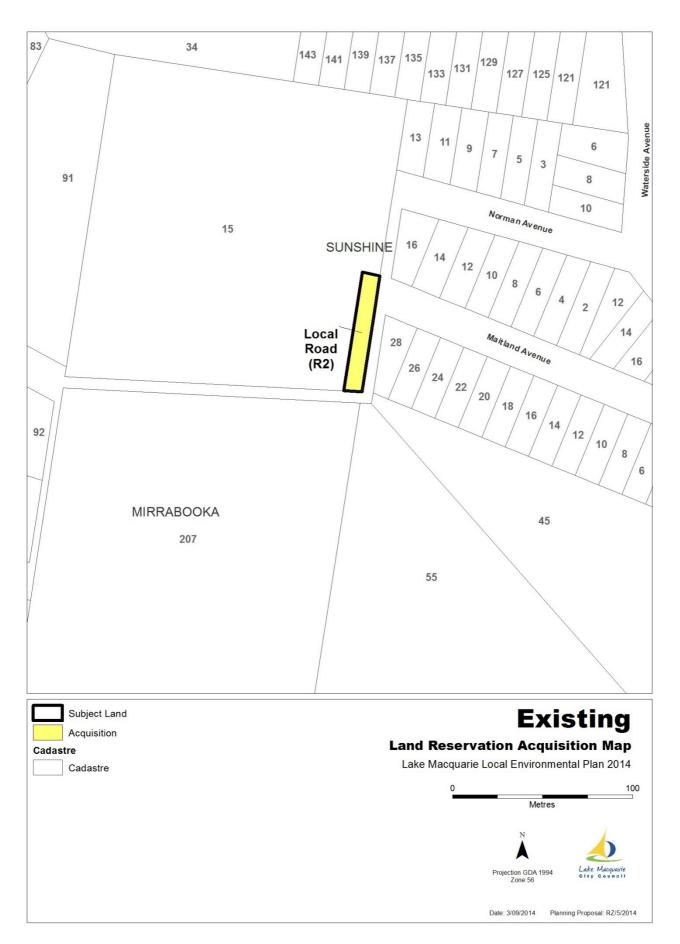


Figure 20: Item 5 - Existing Land Reservation Acquisition Map (LRA)

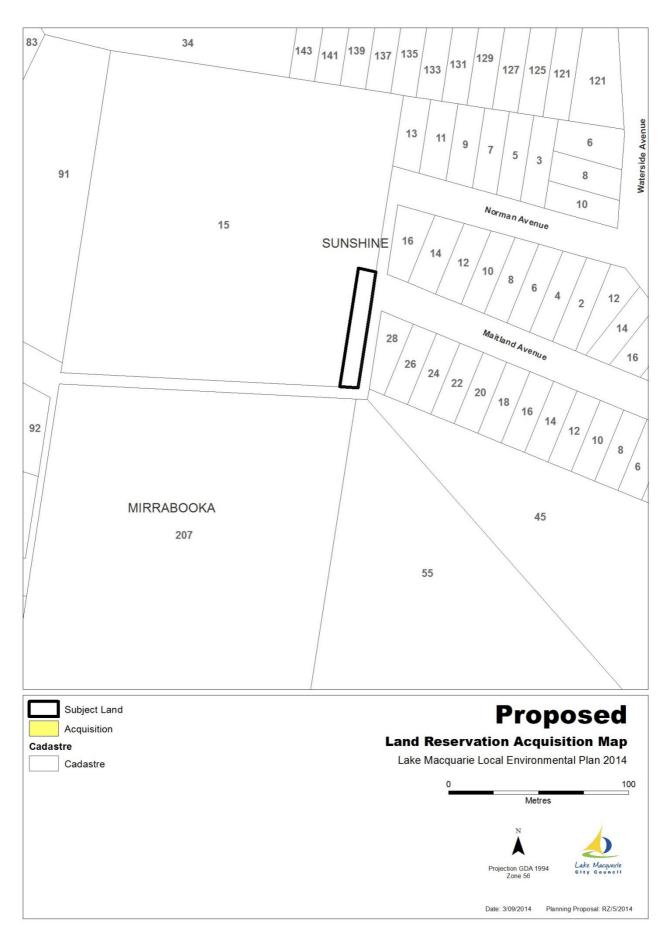


Figure 21: Item 5 - Proposed Land Reservation Acquisition Map (LRA)

Item 6: 52 Manhire Road, WYEE

- Figure 22: Item 6 Aerial photograph of subject land
- Figure 23: Item 6 Existing Land Zoning Map (LZN)
- Figure 24: Item 6 Existing Land Reservation Acquisition Map (LRA)
- Figure 25: Item 6 Proposed Land Reservation Acquisition Map (LRA)



Figure 22: Item 6 - Aerial photograph of subject land

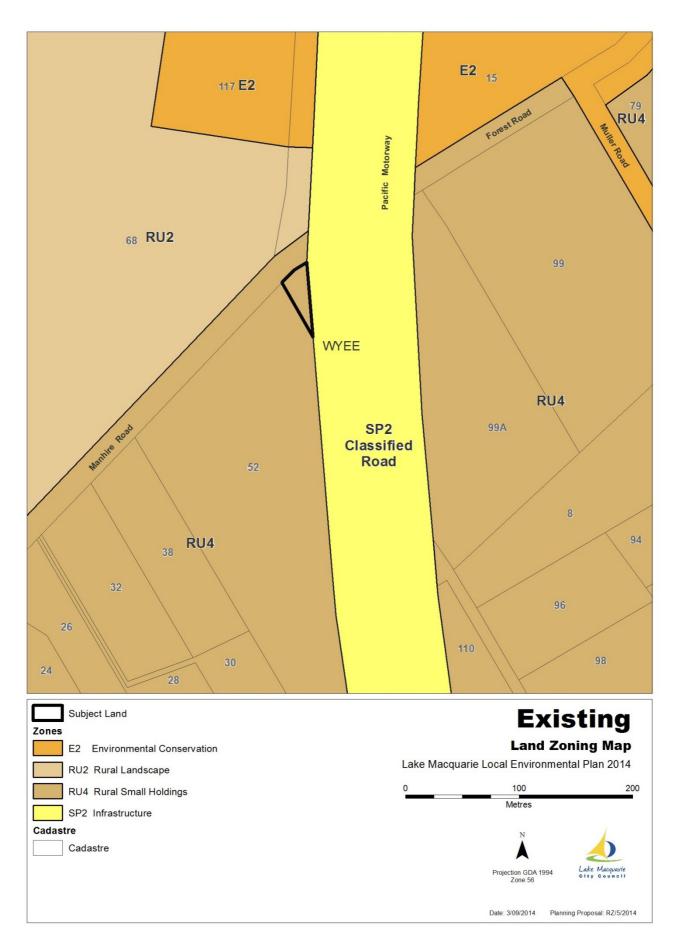


Figure 23: Item 6 - Existing Land Zoning Map (LZN)

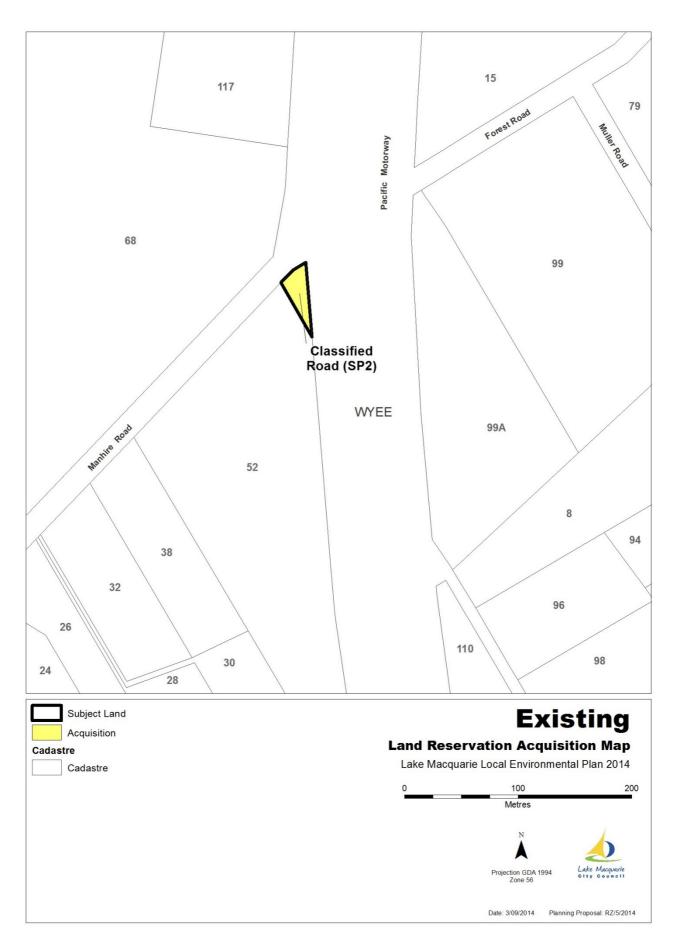


Figure 24: Item 6 - Existing Land Reservation Acquisition Map (LRA)

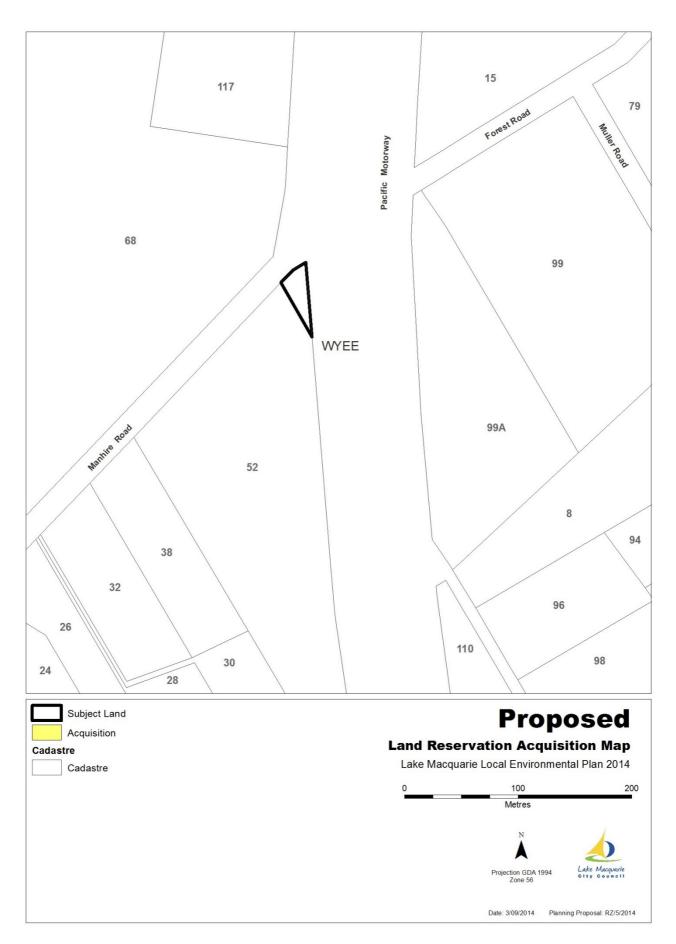


Figure 25: Item 6 - Proposed Land Reservation Acquisition Map (LRA)

Item 7: Multiple lots on King Street and Yarrawonga Park Road, BALCOLYN

- Figure 26: Item 7 Aerial photograph of subject land
- Figure 27: Item 7 Existing Land Zoning Map (LZN)
- Figure 28: Item 7 Existing Land Reservation Acquisition Map (LRA)
- Figure 29: Item 7 Proposed Land Reservation Acquisition Map (LRA)

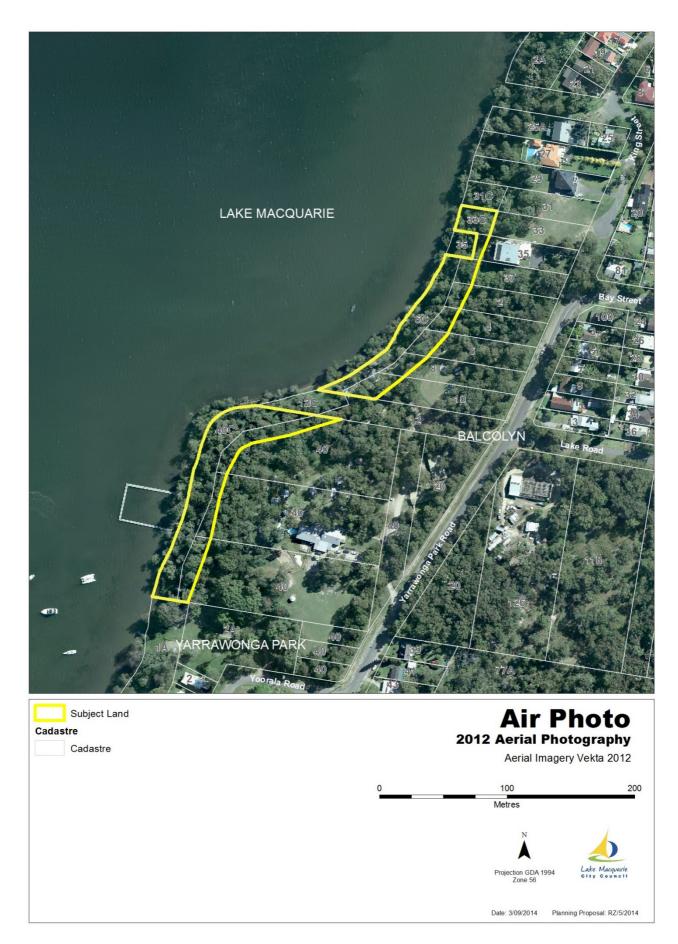


Figure 26: Item 7 - Aerial photograph of subject land



Figure 27: Item 7 - Existing Land Zoning Map (LZN)

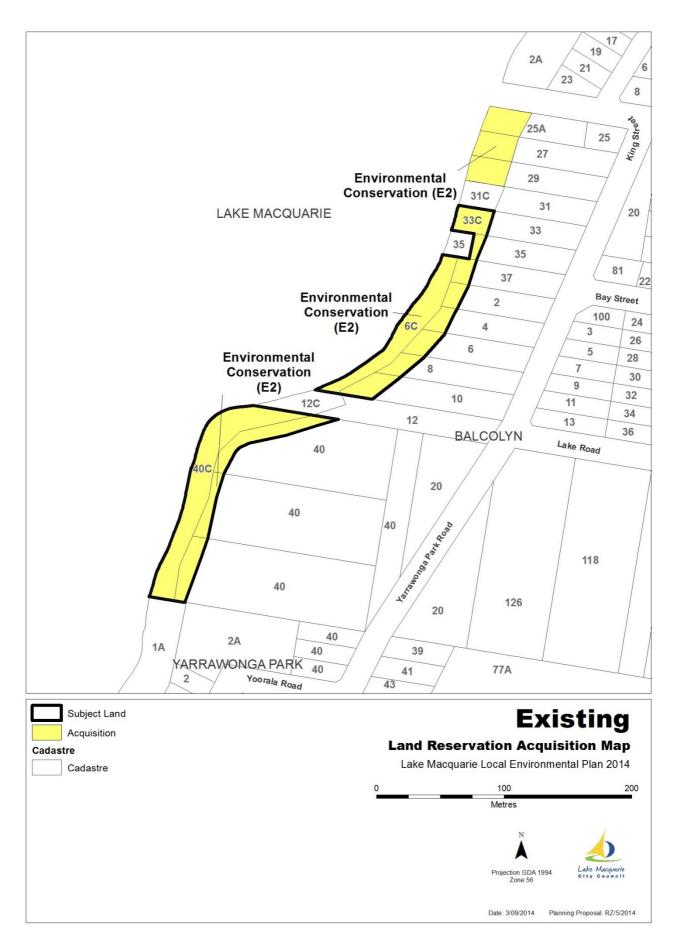


Figure 28: Item 7 - Existing Land Reservation Acquisition Map (LRA)

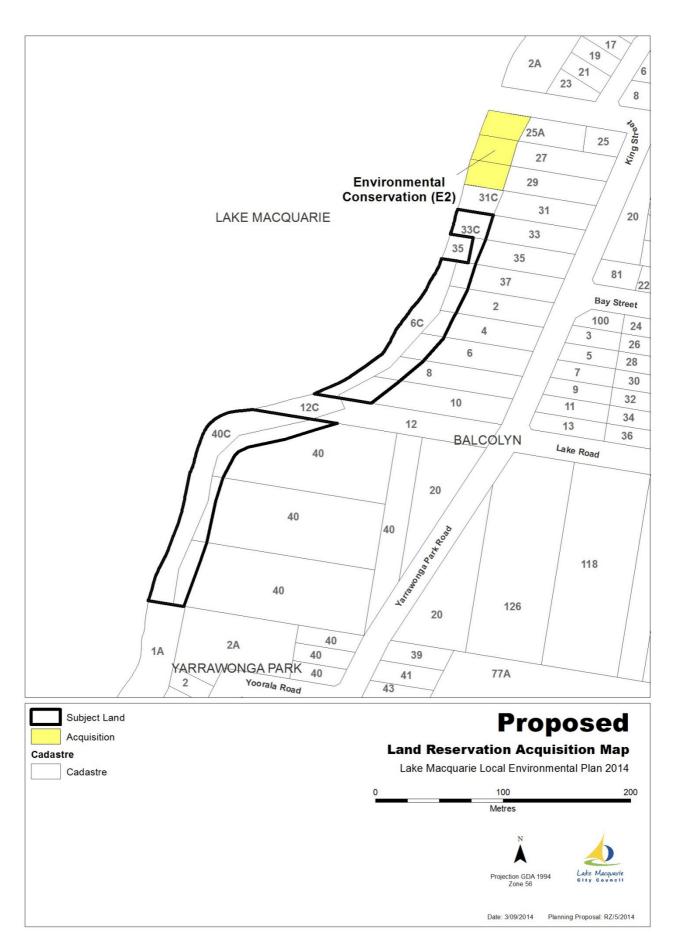


Figure 29: Item 7 - Proposed Land Reservation Acquisition Map (LRA)

Item 8: Rocky Point Road (Road Reserve), ERARING

- Figure 30: Item 8 Aerial photograph of subject land
- Figure 31: Item 8 Existing Land Zoning Map (LZN)
- Figure 32: Item 8 Existing Land Reservation Acquisition Map (LRA)
- Figure 33: Item 8 Proposed Land Reservation Acquisition Map (LRA)




Figure 30: Item 8 - Aerial photograph of subject land

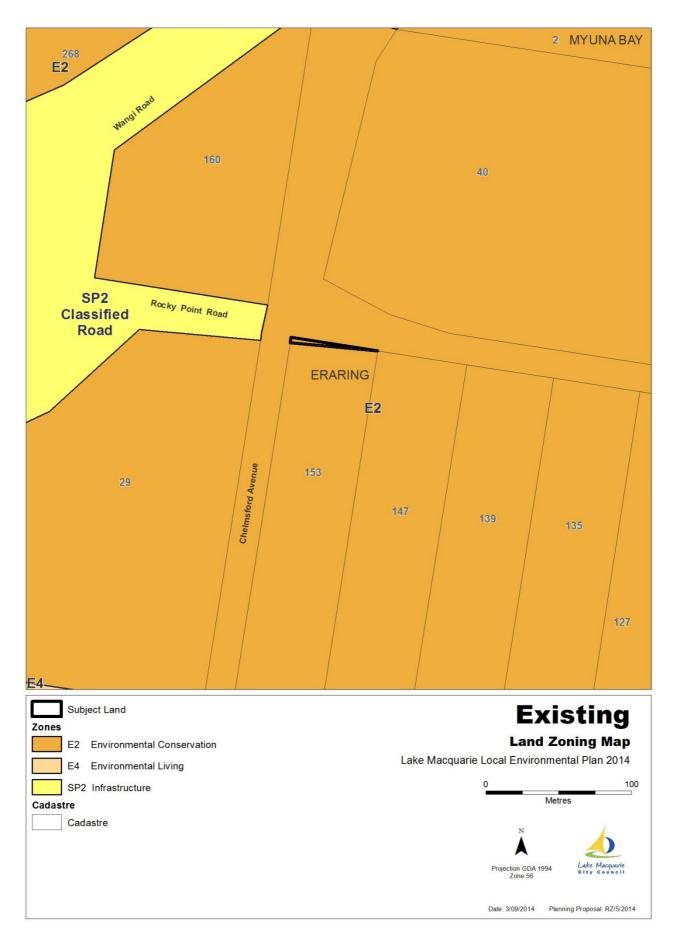


Figure 31: Item 8 - Existing Land Zoning Map (LZN)